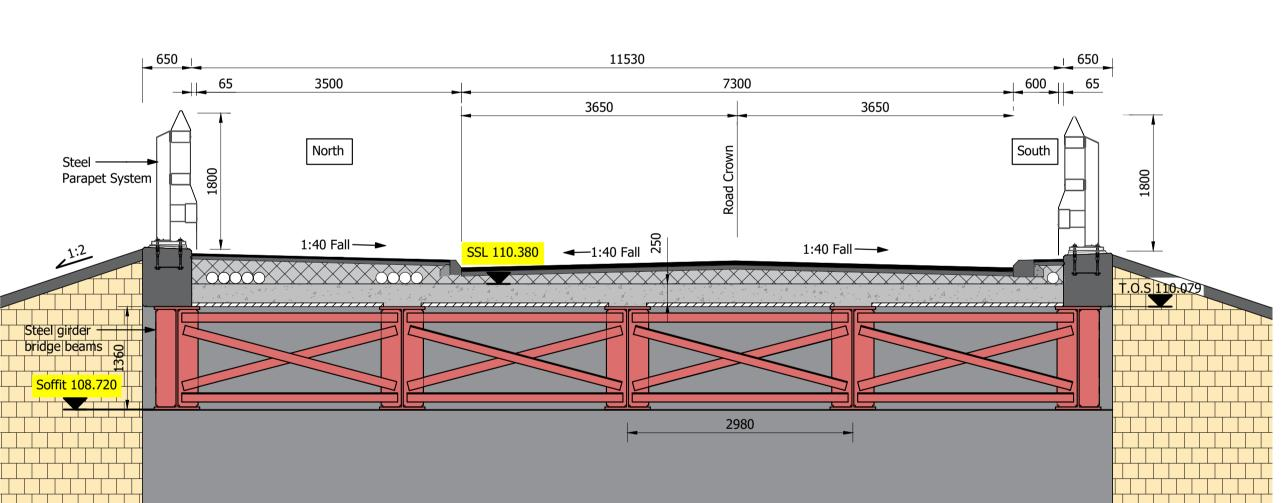
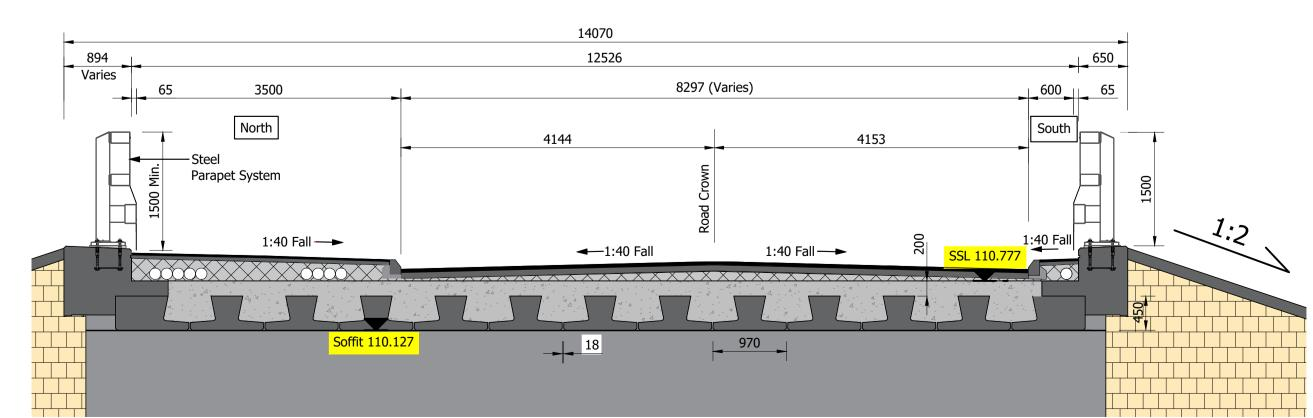


Proposed Bridge (Location Plan)

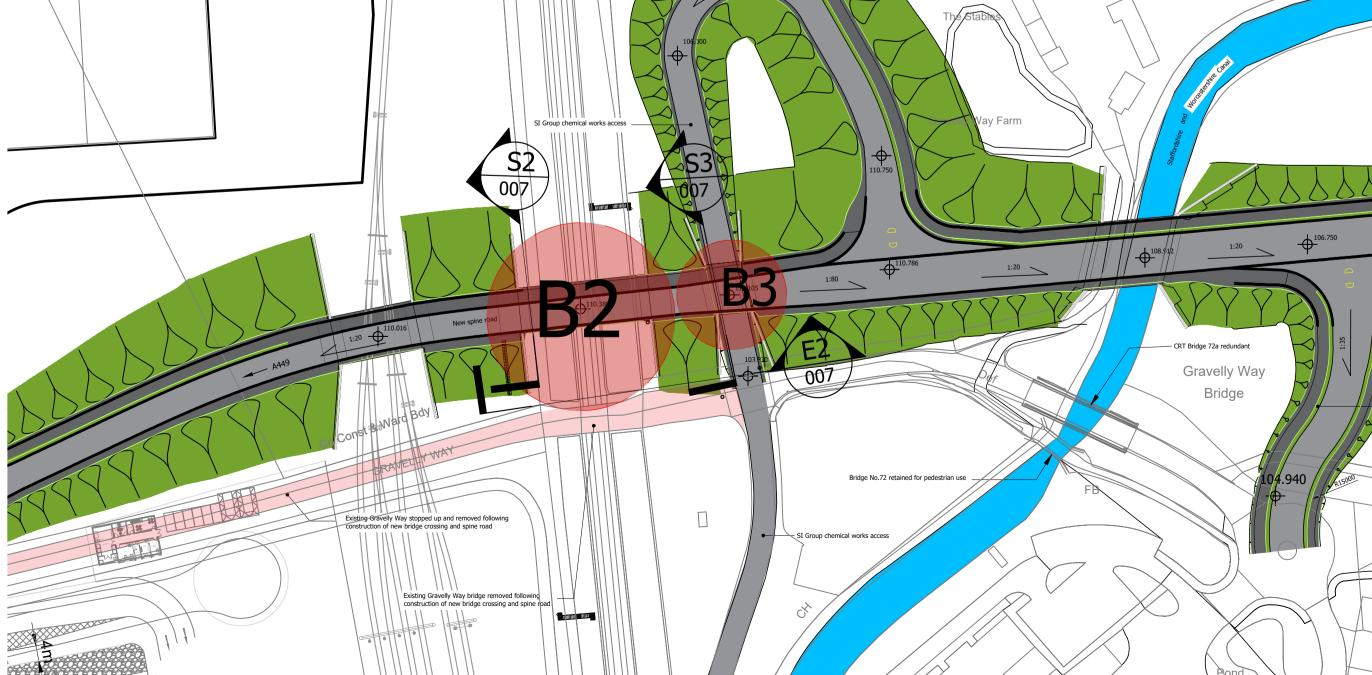




B2 - Proposed Road Bridge, Over Existing West Coast Main Line (Section S2) (Scale 1:50)



B3 - Proposed Road Bridge, Over Existing SI Group Access Road (Section S3) (Scale 1:50)



Denotes bridge carriageway and soffit levels subject to Article 4 of the DCO

External References:

<u>Notes</u>

P14 Bridge 3 south verge width reduced May 2023 LW P13 Text colour changed to blue April 2023 LW P12 Bridge clear span updated. Nov 2022 LW Road levels updated. Wingwalls updated. P11 Bridge carriageway and soffit levels 04/04/18 VRL highlighted. Key added. P10 Waldeck logo added 16/03/18 NG P9 Drawing Status updated, scale bar added 16/03/18 NG P8 Drawing title & Document number 04/04/18 NG amended, WMI order limits updated P7 Document & regulation number 04/04/18 NG amended, drawing title & bridge location plan amended P6 Plan View removed, notes & reference 04/04/18 NG levels amended P5 Scale bars added 16/03/18 NG 06/03/18 JRB P4 Updated to suit masterplan rev.33, sheet size changed to A1 P3 Sheet size changed to A3 30/06/18 TP P2 Updated to suit masterplan rev.22 02/05/17 NG Mounds and embankments included P1 PRELIMINARY FIRST ISSUE 23/03/17 TP

## West Midlands Interchange

nternal Bridge Span Denotes bridge abutment positions

subject to Article 4 of the DCO

THE WEST MIDLANDS RAIL FREIGHT **INTERCHANGE 2020** 

**Drawing Status Final** 



Drawing Size A1

P14

**Drawing Title** 

Road Bridge B2 and B3

Regulation		Document	
5 (2) (o)		2.18C	
Drawn TP	Date July 2018	Scale As Shown	Reviewed TL
D N.	•		<b>D</b>

1516-0425-WDK-SI-C-300-007